

## **PERMITTED**



Permitted North Elevation - Contiguous 1:500

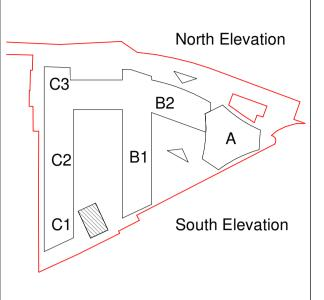


Permitted South Elevation - Contiguous

1:500

DO NOT SCALE FROM THIS DRAWING. USE FIGURED DIMENSIONS IN ALL CASES. VERIFY DIMENSIONS ON SITE AND REPORT ANY DISCREPANCIES TO THE ARCHITECTS IMMEDIATELY. THIS DRAWING TO BE READ IN CONJUNCTION WITH THE ARCHITECTS SPECIFICATION. © THIS DRAWING IS COPYRIGHT AND MAY ONLY BE REPRODUCED WITH THE ARCHITECTS

OSi License Number - AR 0052219 Projection / Spatial Reference: Projection= IRENET95\_irish\_Transverse\_Mercator Centre Point Coordinates: X,Y= 713657.3699,734403.2446 X,Y= 713657.3699,734403
Reference Index:
Map Series | Map Sheets
1:1,000 | 3263-02
1:1,000 | 3263-08
1:1,000 | 3263-07
1:1,000 | 3263-03
Vertical Datum:
MALIN HEAD



**Materials Legend** No. DESCRIPTION

POLISHED PRE-CAST GRANITE MIX FACADE

POLISHED PRE-CAST GRANITE CILL

POWDER-COATED ALUMINIUM WINDOW

Planning Application Legend

Description SITE BOUNDARY LINE

CONSENTED BUILDINGS UNDER APPLICATION REF: ABP-306569-20

CONSENTED BUILDING UNDER APPLICATION REF: ABP-310567-21

CRITICAL DIMENSIONS TO SITE BOUNDARY OR ADJACENT STRUCTURES

Symbol

P01 18/10/23 WM Issued for Planning

reddy architecture +urbanism

Reddy Architecture + Urbanism Dartry Mills,
Dartry Road
Dublin 6, D06 Y0E3. T: +353 (0)1 4987000 W: www.reddyarchitecture.com E: info@reddyarchitecture.com

Client Details:
Ruirside Developments Ltd.

Project Details: PGATE

42A Parkgate Street, Dublin 8

Drawing Title:
Permitted North & South Contiguous Elevations

P18-107D-A 18/10/23 1:500 Drawn By: EOB Planning Purpose Planning Permission Checked By: RM

PGATE-RAU-ZZ-ZZ-DR-A-ELE-30202